Mid-County Region Community Data . •



The Mid-County Region consists of the communities of Ashton, Aspen Hill, Brookeville, Capital View, Derwood, Forest Glen, Glenmont, Kemp Mill, Kensington, Layhill, Norbeck, Olney, Sandy Spring, Upper Rock Creek, and Wheaton communities. Geography of the Mid-County Region



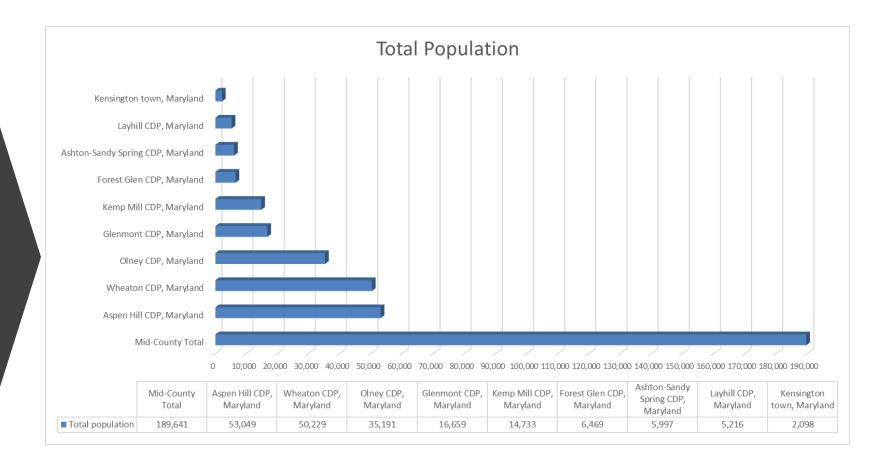
Mid County Population: 189,000 Montgomery County Population: 1.2 million

How Our Numbers are Estimated

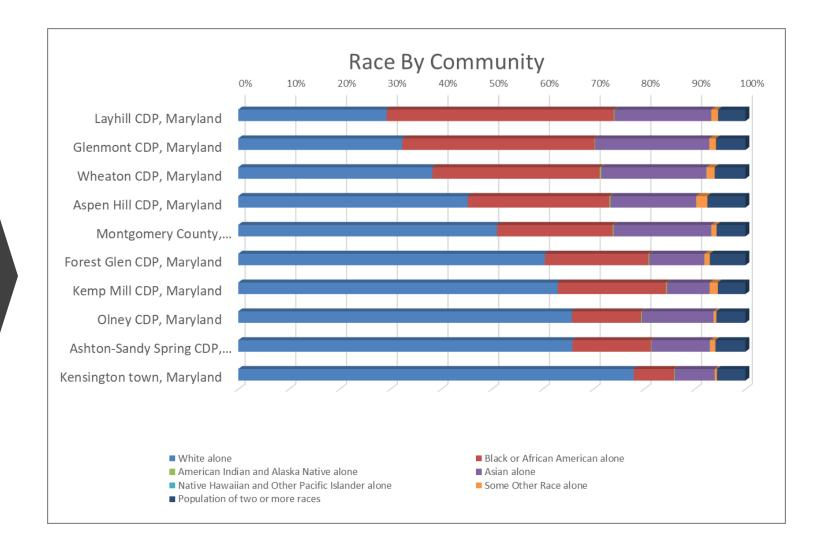
Our estimates are produced using aggregate data from zip codes and Census Designated Places (CDP's) collected by the 2019 American Community Survey

 Kensington, Layhill, Ashton-Sandy Spring, Forest Glen, Kemp Mill, Glenmont, Olney, Wheaton and Aspen Hill are the CDP's corresponding to the Mid-County Region in the American Community Survey.

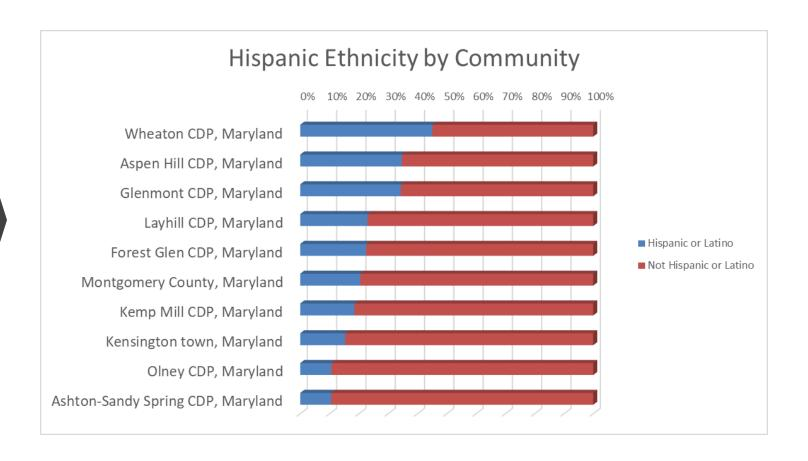
Mid-County Population



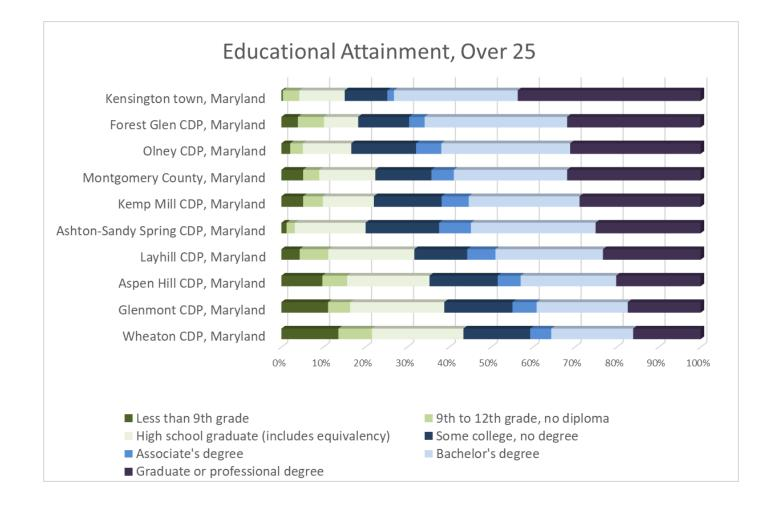
Race in Mid-County



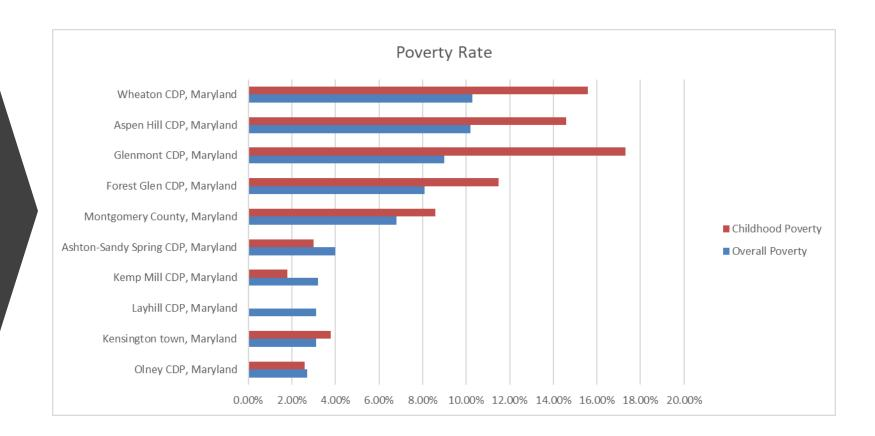
Hispanic Ethnicity in Mid-County



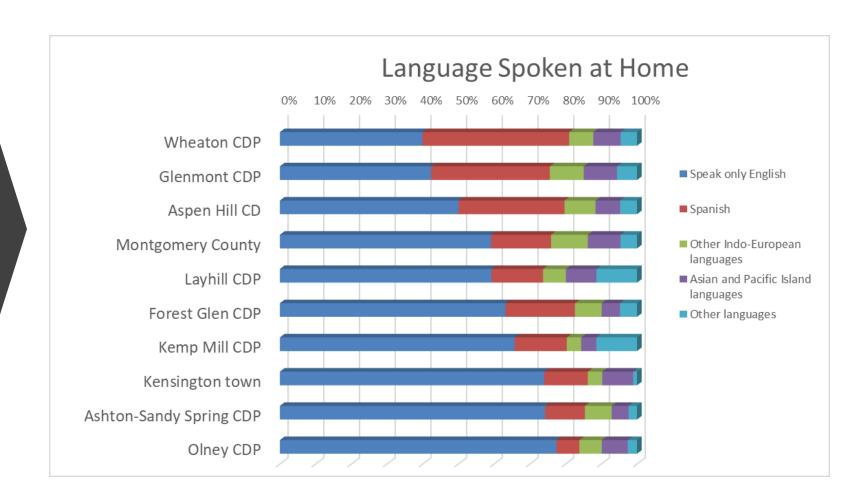
Education in Mid-County



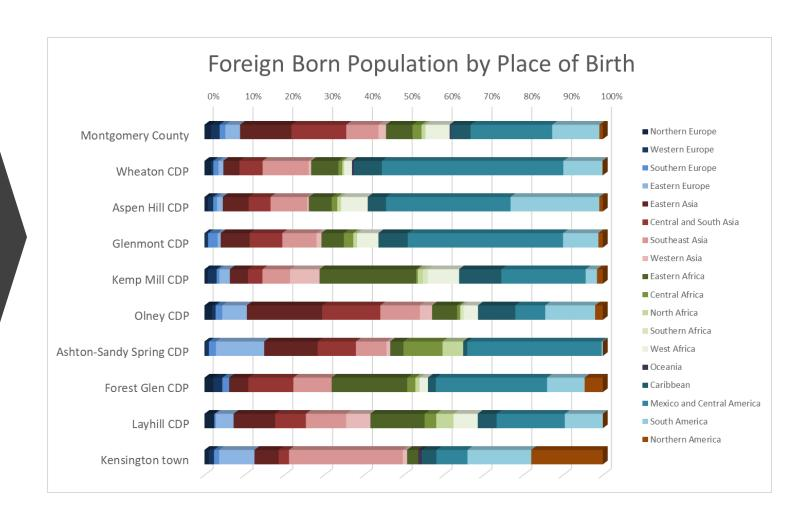
Poverty in Mid-County



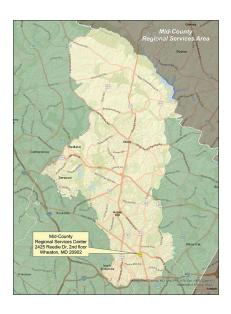
Languages in Mid-County

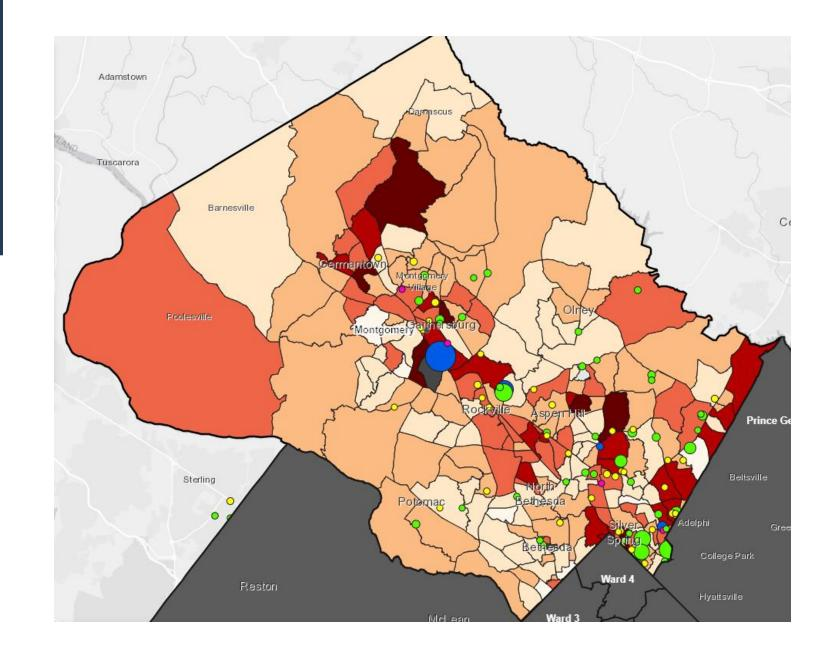


National
Origin in
Mid-County



Food Insecurity Heat Map Source: Capital Area Food Bank 2021-2022





Created By: Gwendolyn Peyton | Montgomery County Council Fellow | Summer 2022 Last Updated 8/8/2022

